

Chart Number: 2021

Title: Harbours and Anchorages in the West Solent Area

Scale: Sheet of Plans

Datum:

Print Date: 25 Aug 2008

This chart has been reproduced from the Admiralty RYA Electronic Chart Plotter on the understanding that it will only be used in support of navigation. Persons using this chart information should be aware of the contents of the End User Licence Agreement.

© Crown Copyright 2007

Radio Ham sailing weekend 23rd & 24th August 2008. Aboard CYGNET, an 8M Catalac catamaran. Crew:- Roger, Stuart, Geoff and Don. Departed from Lymington bound for Gosport 24/08/08.

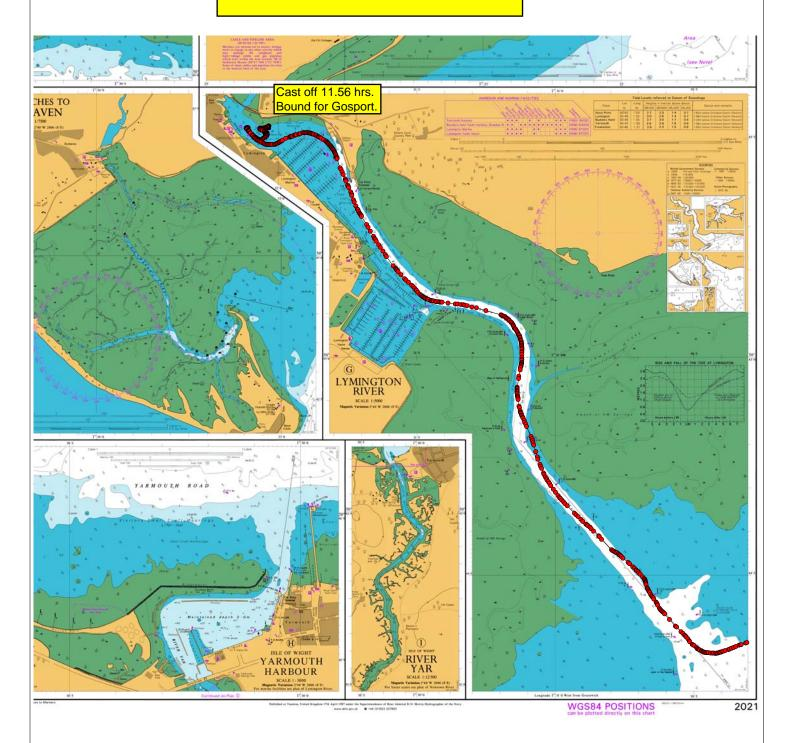




Chart Number: 2035 Title: Western Approaches to The Solent

Scale: 1:25000

Datum: European 1989 (ETRS89) Print Date: 25 Aug 2008

This chart has been reproduced from the Admiralty RYA Electronic Chart Plotter on the understanding that it will only be used in support of navigation. Persons using this chart information should be aware of the contents of the End User Licence Agreement.

© Crown Copyright 2007

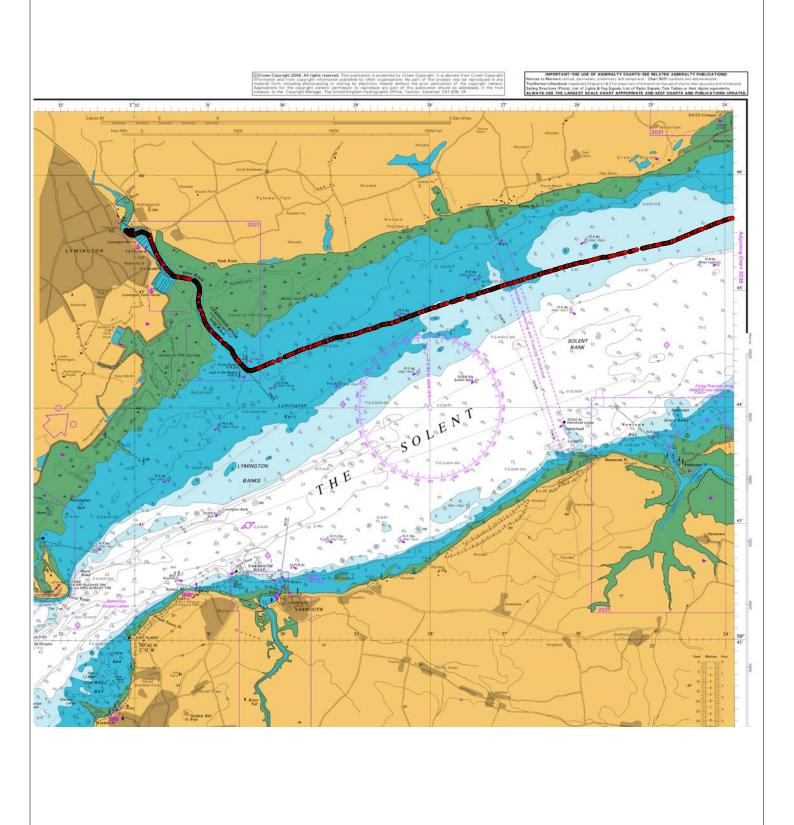




Chart Number: 2036

Title: The Solent and Southampton Water

Scale: 1:25000

Datum: European 1989 (ETRS89) Print Date: 25 Aug 2008

This chart has been reproduced from the Admiralty RYA Electronic Chart Plotter on the understanding that it will only be used in support of navigation. Persons using this chart information should be aware of the contents of the End User Licence Agreement.

© Crown Copyright 2007

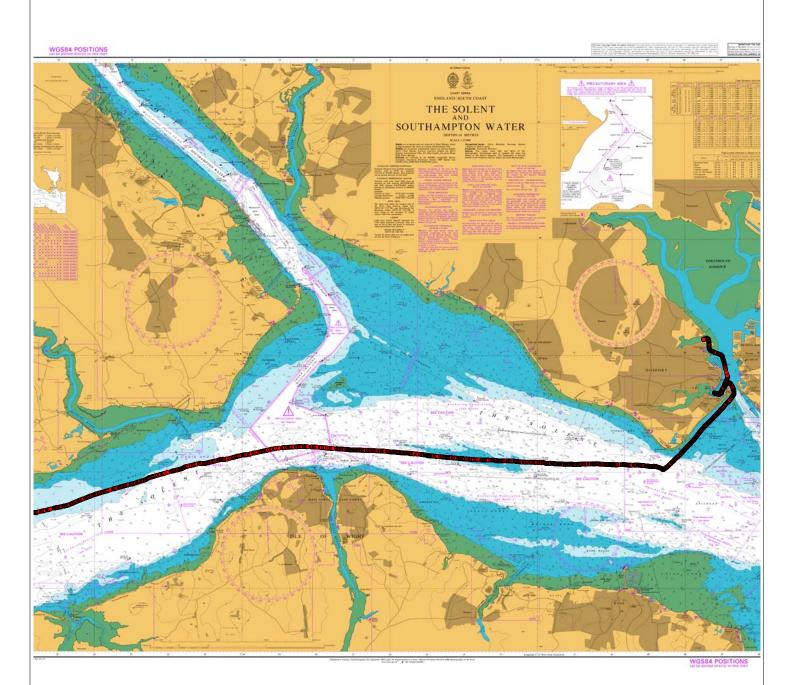




Chart Number: 2631 Title: Portsmouth Harbour

Scale: 1:7500

Datum: European 1989 (ETRS89) Print Date: 25 Aug 2008

This chart has been reproduced from the Admiralty RYA Electronic Chart Plotter on the understanding that it will only be used in support of navigation. Persons using this chart information should be aware of the contents of the End User Licence Agreement.

© Crown Copyright 2007

Arrive Gosport Cruising Club 15.57

