

Chart Number: 2631 Title: Portsmouth Harbour Scale: 1:7500 Datum: European 1989 (ETRS89) Print Date: 25 Aug 2008 This chart has been reproduced from the Admiralty RYA Electronic Chart Plotter on the understanding that it will only be used in support of navigation. Persons using this chart information should be aware of the contents of the End User Licence Agreement. © Crown Copyright 2007

Radio Ham sailing weekend 23rd & 24th August 2008. Aboard CYGNET, an 8M Catalac catamaran. Crew:- Roger, Stuart, Geoff and Don. Departed from Gosport bound for Lymington 23/08/08.

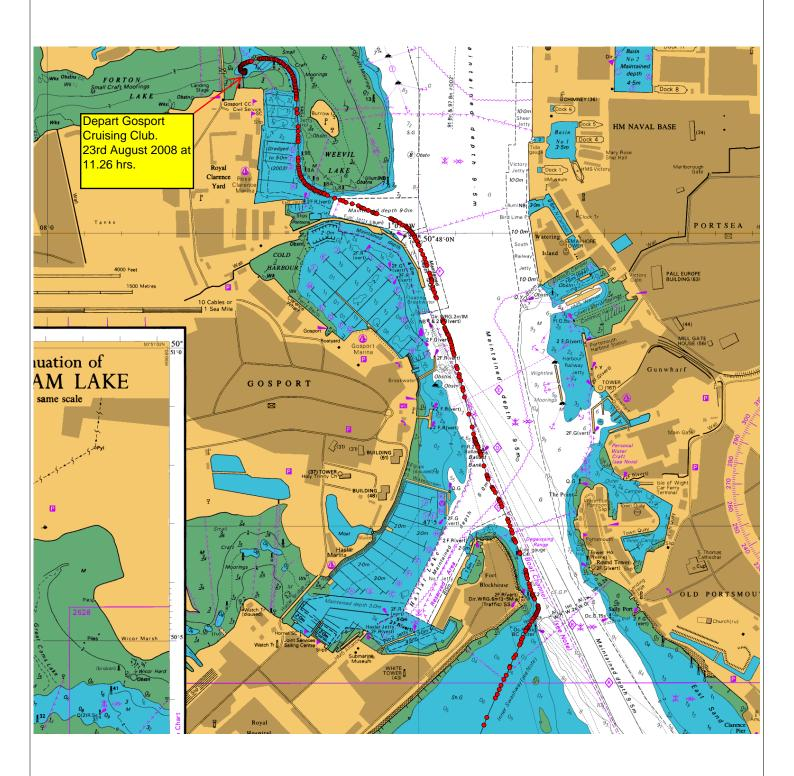
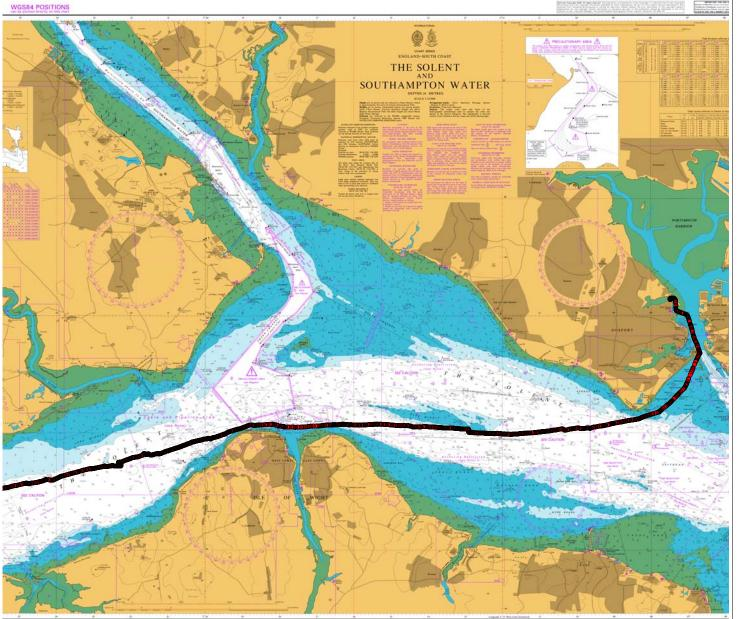




Chart Number: 2036 Title: The Solent and Southampton Water Scale: 1:25000 Datum: European 1989 (ETRS89) Print Date: 25 Aug 2008 This chart has been reproduced from the Admiralty RYA Electronic Chart Plotter on the understanding that it will only be used in support of navigation. Persons using this chart information should be aware of the contents of the End User Licence Agreement. © Crown Copyright 2007



WGS84 POSITIONS

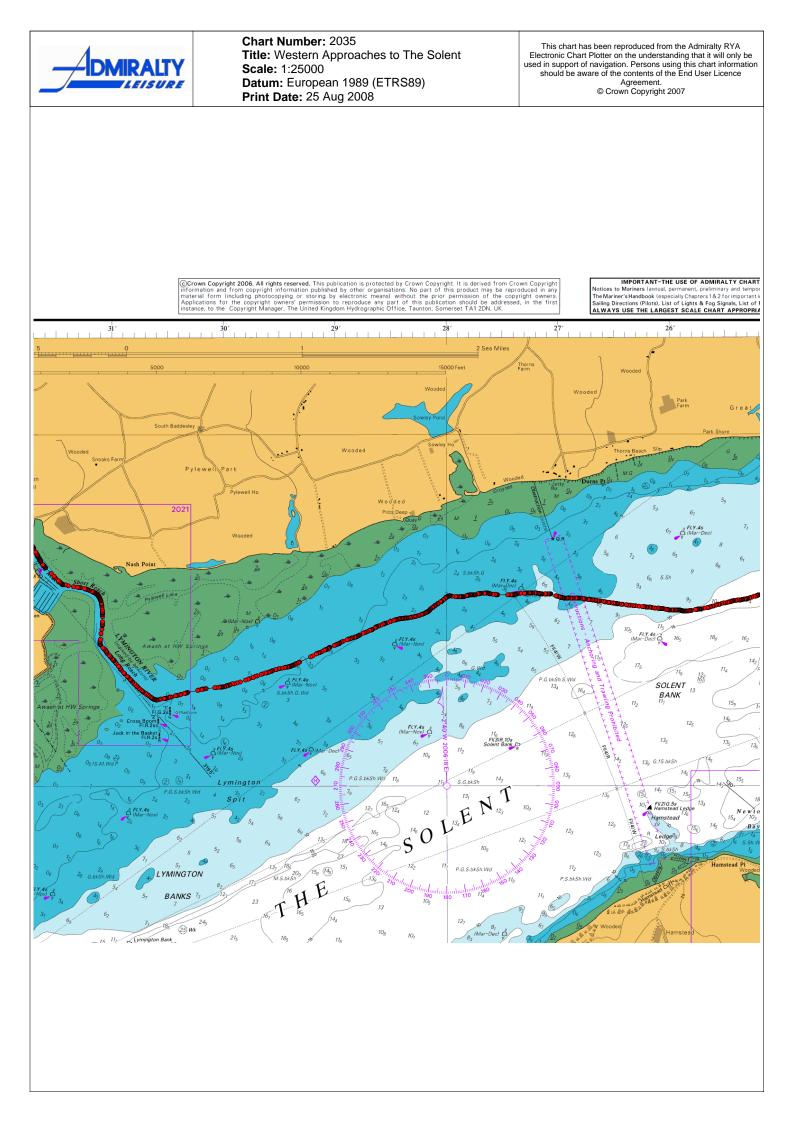




Chart Number: 2021 Title: Harbours and Anchorages in the West Solent Area Scale: Sheet of Plans Datum: Print Date: 25 Aug 2008

This chart has been reproduced from the Admiralty RYA Electronic Chart Plotter on the understanding that it will only be used in support of navigation. Persons using this chart information should be aware of the contents of the End User Licence Agreement. © Crown Copyright 2007

Arrive Lymington Town Quay 230808, moored up at 16.28 hrs.

